WESTOW MONNING NEWS MONDAY NOVEMBER ? (ON REVERSE)

## PUBLIC NOTICES

SOUTH HAMS DISTRICT COUNCIL

TOWN AND COUNTRY PLANNING ACT 1971

TOWN AND COUNTRY AMENITIES ACT 1974

DESIGNATION OF CONSERVATION AREAS

NOTICE IS HEREBY GIVEN that in accordance with the provisions of Section 277 of the Town and Country Planning Act 1971 (as amended b Section 1 of the Town and Countr' Amenities Act 1974), the South Har District Council have designated i Conservation Areas those parts the following villages which ar considered by the District Council to be of special architectural of historical interest, the character and appearance of which it is desirable to preserve and enhance. The villages are: Goveton, Har-

The villages are: Goveton, Har-berton, Harbertonford, Malborough, Newton Ferrers, Ringmore, Sherford, South Pool, Stokenham, Stoke Fleming, Thurlestone, Tuckenhay, Waddeton and West Buckland.

and West Buckland. Future development in these Con-servation Areas will be subject to strict planning controls designed to secure the preservation of the character and general improvement of the area and, in accordance with and subject to the provisions 1 of the above Acts, the consent of the planning authority will be required. to demolish any building or to cut down, top, lop, uproot, with damage or wilfully destroy it. Plane of these areas

S. W Chie


Plans of these areas inspected at the South Han Council Offices at Little P Street, Totnes, during no hours.

Dated this 26th day 1976

## v you can Help....

u are contemplating any alterations to your perty in a Conservation Area, speak to the staff of Jr District Planning Department first, so that they n not only tell you what does and what does not ed planning permission, but also advise you on latters of planning and design.

n most Conservation Areas there is room for improvement, and in many cases the local planning authority will publish a report and plan stating measures which the Council agrees to follow as and when it carries out work in the Area. If you have any suggestions for your Area, write to your local Councillor or Planning Officer.



Ugborough Village Square

There are however many improvements, involving privately owned property, which can only be carried out by private individuals, whether singly or in groups. Your County and District Councils hope that he designation of Conservation Areas will not only ister greater local interest and a more active awareiss of the environment, but will also encourage vate schemes of improvement.

se of us who live or work in a Conservation Area a privilege and a responsibility. We can enjoy ttractive surroundings they provide, but we an obligation with the local authority to do we can to ensure that our heritage is handed act and also enhanced.

## Where they are....

Since 1974 the District Council has designated, with the agreement of the Devon County and local Parish Councils, fifteen Conservation Areas in the South Hams. With similar agreement, the Dartmoor National Park Authority has designated one more, and these are in addition to those already designated by the Devon County Council before that date.


The following is a complete list of all the towns and villages in which Conservation Areas exist, and copies of the maps showing the boundaries may be inspected during normal office hours at the District Council Planning Department, Little Priory, Fore Street, Totnes, telephone Totnes 864444.

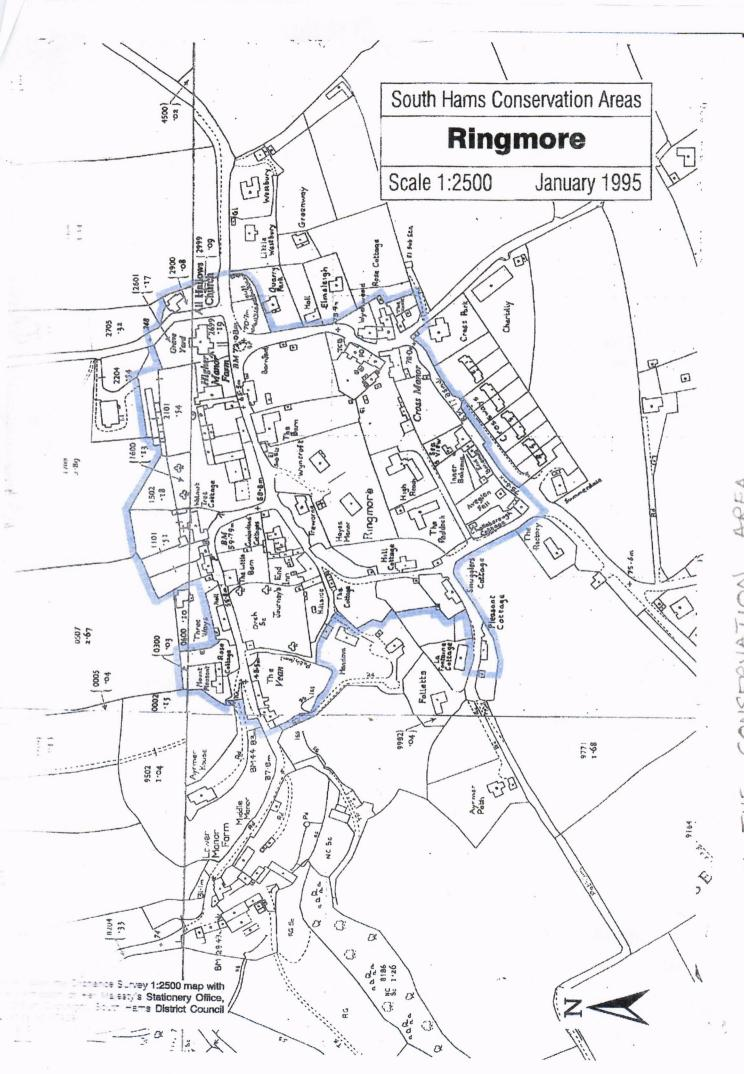
Ashprington **Batson** (Salcombe) Dartmouth Dittisham (Higher) **Dittisham** (Lower) Ermington Goveton Harberton Harbertonford Holbeton Inner Hope Kingsbridge (The Quay) Kingsbridge (Town Centre) Malborough Modbury

**Newton Ferrers** Ringmore Salcombe (Town Centre) Sherford Slapton South Brent South Pool **Stoke Fleming** Stoke Gabriel Stokenham Thurlestone Totnes Tuckenhay Ugborough Waddeton West Buckland

Cover illustration: Bayards Cove in the Outstanding **Conservation Area at Dartmouth** 

Published by the Planning Department of the South Hams District Council, Totnes, Devon.





WALK THE CONSERVATION AREA

